DISPLAY

Alarm

Screen Size 4.2" color LCD
Effective Display Area 92 (W) x 52 (H) mm
Pixel Number 480 (V) x 272 (H) pixels

Display Mode Plotter, Highway, Steering, NAV Data,

Satellite monitor, User Display (Digital, Speedometer, COG)

Memory Capacity 3,000 ship's track points

10,000 waypoints with comments100 routes with 30 waypoints/routeArrival and Anchor watch. Cross track error.

Speed, WAAS (SBAS), Time, Trip

GPS/SBAS (WAAS/EGNOS/MSAS)

Receiver Type GPS: 12 channels parallel, 12 satellites

tracking, C/A code, all-in-view

SBAS: 2 channels

 $\begin{tabular}{ll} Receive Frequency & L1 (1575.42 MHz <math>\pm$ 1.023 MHz) \\ Time to First Fix & Cold start: 90 seconds approx. \\ \end{tabular}

Tracking Velocity 1,000 kn

ACCURACY GPS: 10 m (95% of the time, HDOP≤4)

WAAS: 3 m (95% of the time, HDOP \leq 4) MSAS: 7 m (95% of the time, HDOP \leq 4)

INTERFACE

Ports NMEA0183: 1 port USB: 1 port

Output AAM, APB, BOD, BWC, BWR, DTM, GGA,

GLL, GSA, GSV, RMB, RMC, VTG, XTE,

Input RTE, TLL

POWER SUPPLY 12-24 VDC : 0.7-0.3 A

ENVIRONMENT

Temperature Display unit: -15°C to +55°C

Antenna unit: -25°C to +70°C

Relative humidity 93% or less at +40°C Waterproofing Display unit: IP55

Antenna unit: IP56

EQUIPMENT LIST

Standard

1. Display unit GP-39 ······ 1 unit

- 2. Antenna unit GPA-017 with cable 10 m 1 unit
- 3. Plastic bag
- 4. Standard spare parts and installation materials

Option

- 1. Mast mounting kit
- 2. Flush mount kit

Beware of similar products

All brand and product names are registered trademarks, trademarks or service marks of their respective holders.

Display Unit GP-39

184 7.2"

175 6.9"

204 8.0"

175 6.9"

00

 \bigcirc \bigcirc

Bracket type

0.39 kg 0.86 lb

Flush mount type

GPS Antenna

GPA-017 0.6 kg 1.3 lb 69 2.7"

0.36 kg 0.79 lb



Antenna Unit

1-14UNS1B

Display Unit GP-39

INTERCONNECTION DIAGRAM

Optional supply* Target position and TTL sentence can

be input from the external equipment.

SPECIFICATIONS SUBJECT TO CHANGE WITHOUT NOTICE

FURUNO ELECTRIC CO., LTD.

Nishinomiya, Hyogo, Japan www.furuno.com FURUNO U.S.A., INC. Camas, Washington, U.S.A. www.furunousa.com FURUNO (UK) LIMITED Havant, Hampshire, U.K.

FURUNO FRANCE S.A.S.

FURUNO ITALIA S.R.L. Gatteo Mare, Italy www.furuno.it

www.furuno.it
FURUNO ESPAÑA S.A.
Madrid, Spain
www.furuno.es

WW..furuno.es
FURUNO DANMARK A/S
Hvidovre, Denmark
www.furuno.dk
FURUNO NORGE A/S
Alesund, Norway
www.furuno.no

FURUNO SVERIGE AB Västra Frölunda, Sweden www.furuno.se FURUNO FINLAND OY Espoo, Finland www.furuno.fi

FURUNO POLSKA Sp. Z o.o. Gdynia, Poland www.furuno.pl FURUNO EURUS LLC FURUNO DEUTSCHLAND GmbH Rellingen, Germany www.furuno.de FURUNO HELLAS S.A. Piraeus, Greece

FURUNO (CYPRUS) LTD

FURUNO SINGAPORE PTE LTD
Singapore
www.rico.com.sg
FURUNO DEUTSCHLAND GmbH
Rellingen, Germany
Www.furuno.com/cn
FURUNO SHANGHAI CO., LTD.
Hong Kong
FURUNO SHANGHAI CO., LTD.
Shanghai, China
www.furuno.com/cn

16053SK Printed in Japan Catalogue No. CACD34730AE

FURUNO

GPS NAVIGATOR

Model GP-39



Highly accurate position fixing **GPS** navigator with clear color LCD

The FURUNO GPS navigator GP-39 provides accurate and reliable position fixing, thanks to a 12-channel GPS receiver combined with integrated SBAS (WAAS/EGNOS/MSAS) technology.

The GP-39 has various display modes (Plotter, Highway, Steering, NAV data, Satellite monitor and 2 usercustomizable modes) on the 4.2" color LCD. Up to 3,000 points of ship track, 10,000 waypoints and 100 routes (each with up to 30 waypoints) can be stored. The waypoint and route data can be exported/imported via a USB flash drive or signal converter.

The GP-39 can be networked with a fish finder, sonar, radar or other navigation equipment for feeding



- ▶ Newly designed GPS core delivers enhanced position fixing accuracy
- ▶ 4.2" high-resolution color LCD
- Storage for 3,000 track points, 10,000 waypoints and 100 routes
- ► SBAS capable for better positioning calculations*
 - * SBAS is a general term for a GPS navigation system with differential correction by means of geostationary satellites. In the US, it is called WAAS (Wide Area Augmentation System), whereas in Europe and Japan, it is called EGNOS (European Geostationary Navigation Overlay System) and MSAS (MSAT Satellite-based Augmentation System), respectively.
- ▶ Share and display position information on networked equipment such as a fish finder, sonar, radar, etc.
- ▶ 7 display modes available, including 2 usercustomizable modes
- ► Waypoint and route data can be exported/imported via a USB flash drive or signal converter
- ► Multi-language ready : English, French, Spanish, Chinese, Vietnamese, Malay, Indonesian and Thai

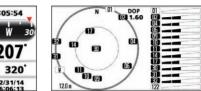
Various Displays

The GP-39 can display navigational data in a variety of formats, allowing you to select which data you want displayed.

[0.50 NM]	=	+	
10.0		•	N \$8 00.250
331			N 28 00.125
33 I	W 129 00,250	W 123 00,000	W 122 51

Plotter


The plotter display traces own ship's track and shows position on a 2D map. This mode presents various data and information with graphic symbols and icons.



Steering

00н00м

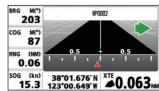
Steering information with a bearing scale is shown.



Satellite Monitor

The satellite monitor display shows the condition of GPS and GEO (SBAS) satellites.

Number, bearing and elevation angle of all GPS and GEO satellites (if applicable) in view are displayed.



Highway

3D view of own ship's progress towards the destination (wavpoint). This mode is best used for navigation where a straight-line course can be followed



NAV data

The NAV data display shows receiver status, position in latitude and longitude, speed over ground, course over ground, date and time



COG (selectable as a user display)

COG display shows course over ground in analog format and speed over ground in digital format.

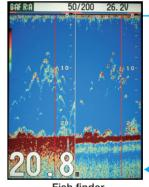


Digital (selectable as a user display)

The digital display shows one to four items of digital navigation data. You can select which data you want displayed from various sources, such as Position, COG, SOG, etc.

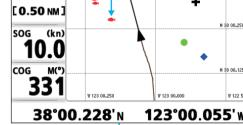
Interconnection with fish finder/sonar/radar

The GP-39 delivers the position information to an interfaced fish finder or sonar, Also, the GP-39 receives the TLL (Target Latitude/Longitude) sentence from networked fish finders or sonars and can display the received information. This allows you to mark fish school locations easily





TLL (Target Latitude/Longitude) sentence



Position information

Waypoint and route data transfer

Waypoint, route data and setting information can be exported/imported via a USB flash drive between GP-39 units. The waypoint and route data in GP-32 can be transferred to GP-39 by means of signal converter. You can backup information, or share useful information between vessels





Easy to mount on/off the bracket

The improved hanger allows the display unit to be mounted or un-mounted easily. The display unit can be carried in the bag (standard supply)

